General Landbird Monitoring in Clark County 2008 - 2013

With Focus on Nine Priority Species (2005-GBBO-581-P)

Elisabeth M. Ammon and Jen Ballard, Great Basin Bird Observatory



Scope of GBBO Landbird Monitoring

- Regional
- Includes all birds more effective for small diurnal landbirds than other groups
- Standardized methods
- Can be scaled up and down

Goals in Regional Monitoring

- Determine population size
- Detect major population changes
 - 80% power to detect a 50% change in 20 years, for most species
 - Significance level of 0.10 (two-tailed)
 - Incorporating removal of biases (detection ratios)
- Determine habitat suitability criteria for priority landbirds

Nine MSHCP Priority Species

Covered:

Willow Flycatcher

Vermilion Flycatcher

Phainopepla

Summer Tanager

Bell's Vireo

Blue Grosbeak

Evaluation:

Bendire's Thrasher

Le Conte's Thrasher

Gray Vireo

Nevada Bird Count Methods

- Extensive coverage in randomly selected point count transects (stratified by habitat)
- Intensive area searches on a randomly selected subset of sites, for double-sampling
- Habitat and landscape assessments in relation to bird presence

Point Count Method

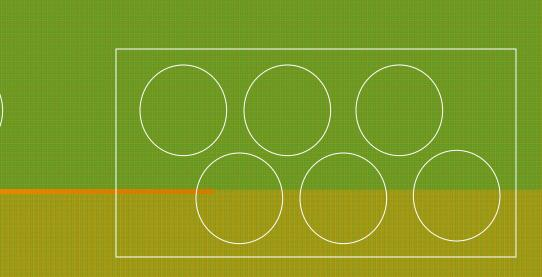
- 10 points per transects
- 10 minute counts (intervals 0-3, 3-5, 5-10)
- At 3 distances (0-50, 50-100, >100), unless DISTANCE is employed

Advantages

- Comparable across habitats
- Random sampling
- Removal methods possible



Double-Sampling Using Point Counts And Intensive Area Searches



To correct for detectability biases of rapid surveys (e.g., season, observer, vocalizations, behaviors)

Distribution of Area Search Effort (8 sites)

Pinyon-juniper (1 site)
Lowland riparian (4 sites)
Mesquite-acacia (1 site)
Salt desert scrub (1 site)
Joshua tree (1 site)

Habitat Suitability (Assessments ~30% completed in Clark County)



Clark County, 2008/09:

97 point count transects 235 surveys

18 area search plots 8-10 visits each

Nevada Bird Count Transect Locations Within Clark County, Nevada Legend Agricultural Aspen Coniferous Forest Joshua Tree Lowland Riparian Mesquite-Catclaw Mojave Scrub Montane Riparian Montane Sagebrush Montane Shrublands Mt. Mahogany Pinyon-Juniper Sagebrush Salt Desert Wetland

Habitat Type	# Surveys	# Transects	
Agricultural	3		
Aspen	1	1/1	
Coniferous Forest	5	4	
Joshua Tree/Yucca	31	18	
Lowland Riparian	29	18	
Mojave Desert Scrub	-13	9	
Mesquite-Acacia	12	13	
Montane Riparian	5	4	
Montane Shrubland	2	2	
Pinyon-Juniper	13	9	
Salt Desert Scrub	7	TO THE PERSON OF	
TOTAL	121	88	

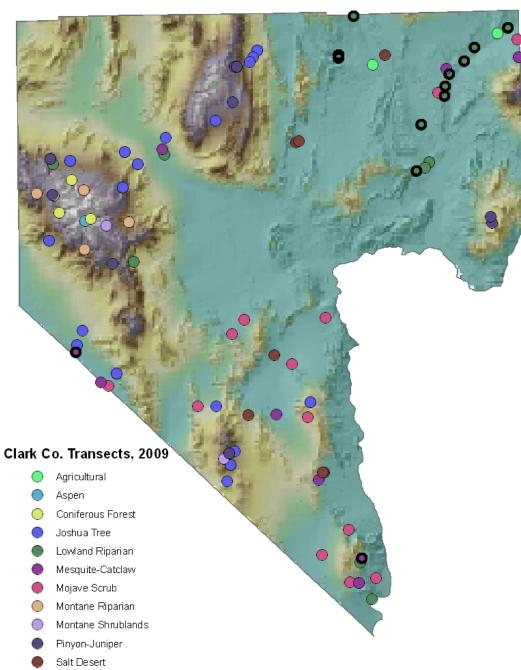
+ 8 area search plots for double-sampling

Number of Transects with 2009 Detections

Habitat Type	Bell's Vireo	Blue Grosbeak	Phaino- pepla	Vermilion Flycatcher	Willow Flycatcher	Summer Tanager
Agricultural	1		1	1		
Aspen						
Coniferous Forest						
Joshua Tree/Yucca			2			
Lowland Riparian	11	9	13	7	2	2
Mojave Desert Scrub			1			
Mesquite-Acacia	2		5			
Montane Riparian						
Montane Shrubland						
Pinyon-Juniper						
Salt Desert Scrub						
TOTAL	14	9	22	8	2	2
	(52)	(32)	(152)	(12)	(5)	(2)

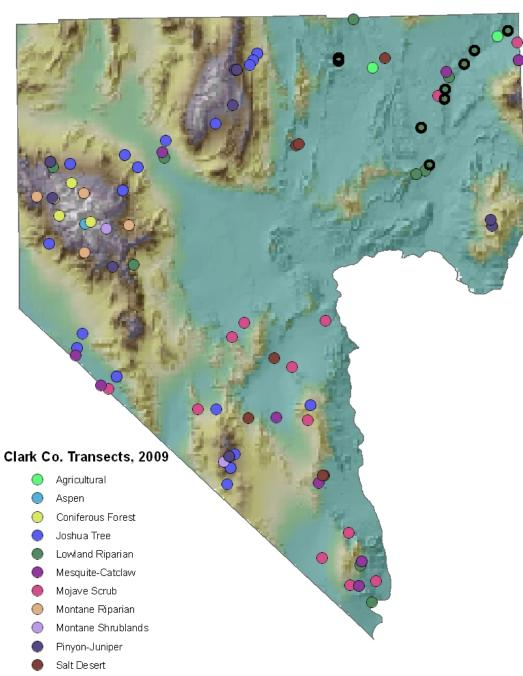
Bell's Vireo: -Lowland riparian -Mesquite-acacia -Moderately rare -At N edge of its range Agricultural Aspen Salt Desert

Bell's Vireo



Blue Grosbeak: -Lowland riparian -Moderately rare -Scarce north of Clark County

Blue Grosbeak

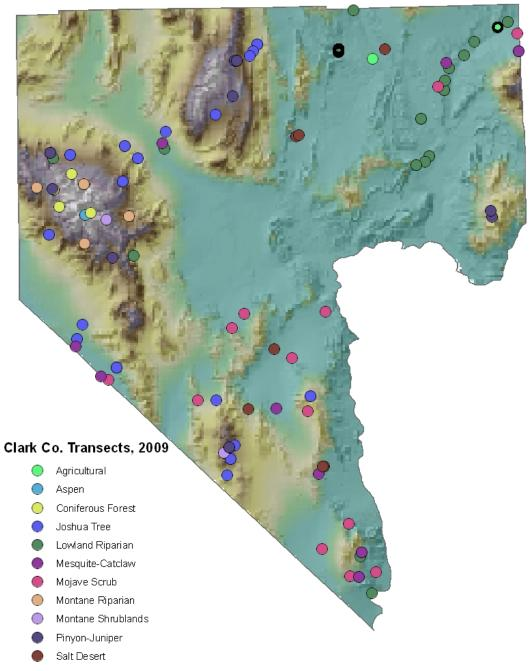


Phainopepla: -Lowland Riparian -Mesquite-Acacia -Moderately rare, near northern edge of its range

Phainopepla Clark Co. Transects, 2009 Agricultural Aspen Coniferous Forest Joshua Tree Lowland Riparian Mesquite-Catclaw Mojave Scrub Montane Riparian Montane Shrublands Pinyon-Juniper Salt Desert

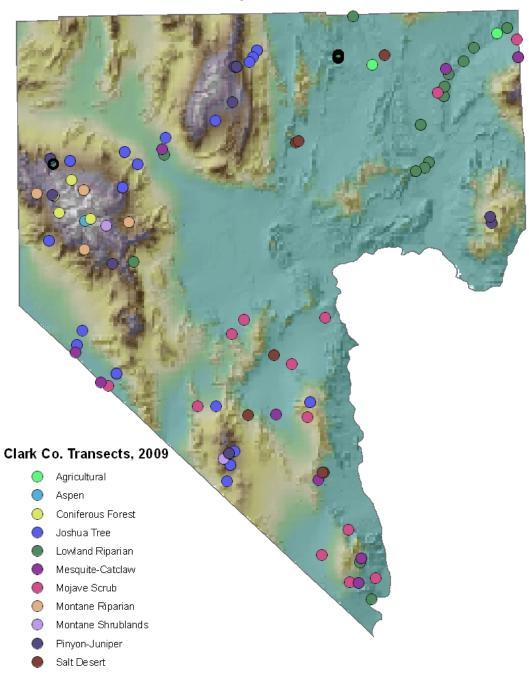
Vermilion Flycatcher: -Riparian edge -Rare throughout the region -Open "parkland" species

Vermilion Flycatcher



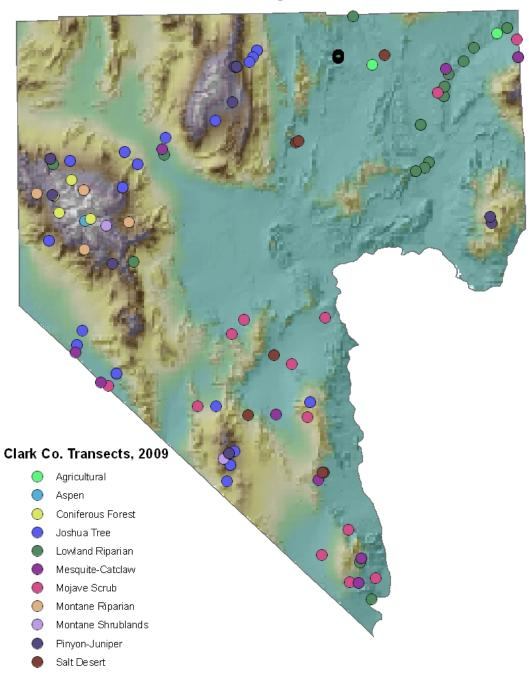
Willow Flycatcher: -Riparian shrublands -Rare throughout the region -Saturated soils

Willow Flycatcher



Summer Tanager: -Lowland Riparian -Rare throughout the region -Mature canopy "specialist"

Summer Tanager



Number of Transects with 2009 Detections

Habitat Type	Bendire's Thrasher	Le Conte's Thrasher	Gray Vireo
Agricultural			
Aspen			
Coniferous Forest			
Joshua Tree/Yucca			1
Lowland Riparian			
Mojave Desert Scrub	1	2	
Mesquite-Acacia		3	1
Montane Riparian			1
Montane Shrubland			
Pinyon-Juniper			6
Salt Desert Scrub			
TOTAL	1	5	9
	(2)	(15)	(46)

Gray Vireo: -Pinyon-Juniper -Moderately common, incl. north of Clark County

Gray Vireo Clark Co. Transects, 2009 Agricultural Aspen Coniferous Forest Joshua Tree Lowland Riparian Mesquite-Catclaw Mojave Scrub Montane Riparian Montane Shrublands Pinyon-Juniper

Salt Desert


Challenges in Clark

County

Priority species use restricted habitats

 Habitats of priority species are often altered

 Priority species are uncommon or rare



Next Steps

- Continue habitat assessments (fall 2009)
- Preliminary habitat suitability models
- Population size estimation, continue to remove biases

Acknowledgments

- Clark County Desert Conservation Program
- U.S. Fish and Wildlife Service
- National Park Service
- Bureau of Land Management
- U.S. Forest Service
- Bureau of Reclamation
- Southern Nevada Water Authority
- USGS Snake River Field Station
- Nevada Department of Wildlife
- Otis Bay Ecological Consultants
- University of Nevada system
- Many other Nevada Bird Count partners
- GBBO field crews and volunteers